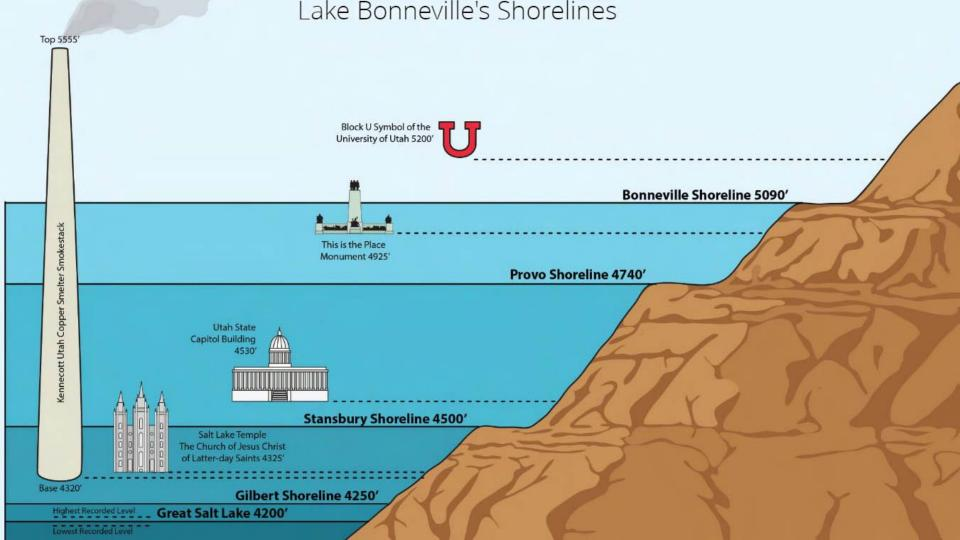


Great Salt Lake and Lake Bonneville (18,000 years ago)













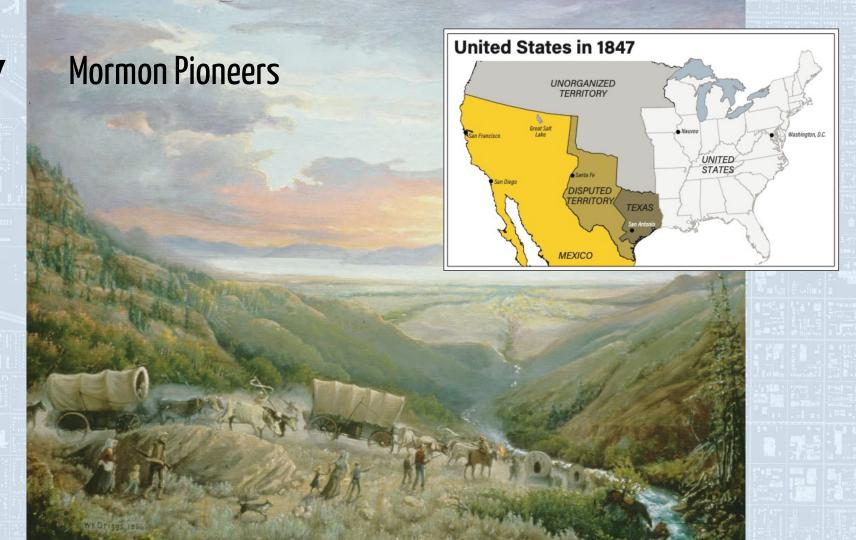




Portland, OR


Taco

Salt Lake City

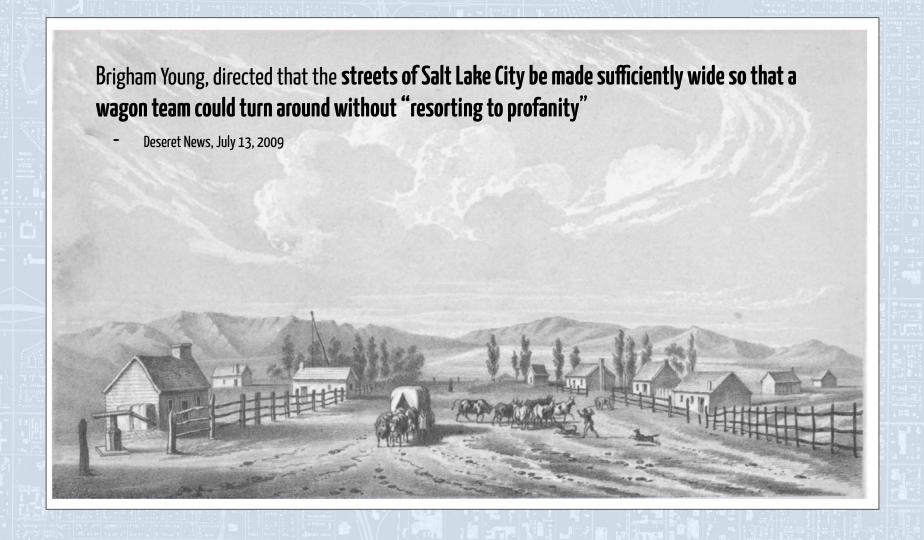


Plat of the City Of Zion

(circa 1833) Joseph Smith










Utah's Coordinate Addressing

0,0 (origin)

200 S, 300 W (SW quad)

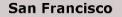


300 N, 200 E (NW quad)

Public Land Survey System (PLSS)



The Western Grid in four Urban Areas Feet 660 132 Chains 10 2





Feet 660 32

Feet 160 170

Fee

Phoenix Salt Lake City



The Western Grid, Explained





The Beehive State




The Busy Bees



Early adopters 1970s

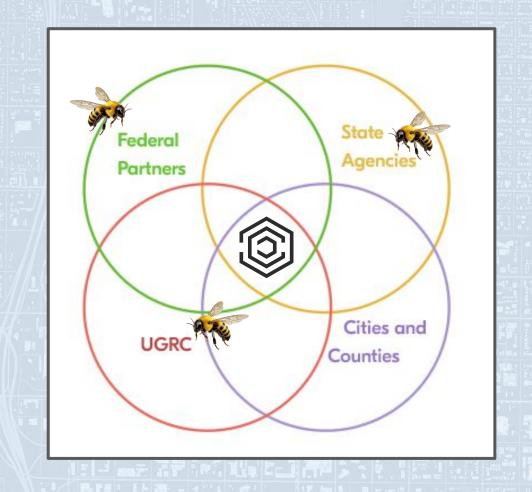









Authoritative



Search Catalog






Wa Water opendata.gis.utah.gov



atlas.utah.gov



SGIDAuthoritative

Atlas Utah

Data and services provided by UGRC.

Click a location on the map for more information

Find Address

Street address

City or Zip code

Find

Find Point of Interest

place name ...

Find City

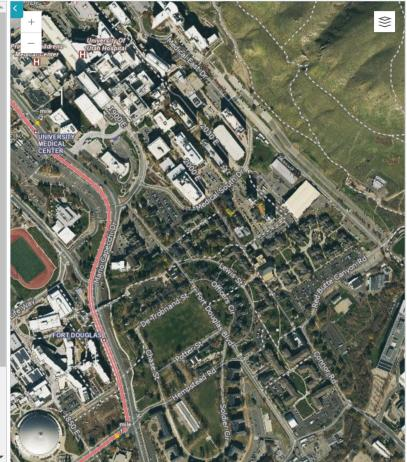
city name ...

Q

Export Map

This web application is a GitHub template that you can use to create















Trailheads*

Trails

Campgrounds

Boat Ramps

Ski Lifts

Commonplaces*


Parks

Golf Courses



Data **Flow**

Authoritative



interconnected geospatial ecosystem





1846

The Donner Party

Salt Lake and the Hastings Cut-off

